

Maple Park , Community Meeting April 23rd 2013





The Park District is applying for a grant for Maple Park

• This does not mean a complete reopening of the Master Plan

- The grant application is for funding elements of the Master Plan
 - Including: Completing the paths around the park Upgrading the ball fields Adding play elements between the ball fields Building a Picnic Shelter Relocating and upgrading the playground

Tonight

- 1. We need to decide on a location for a Picnic Shelter
- 2. Discuss the relocation and upgrade of the Play Ground
- 3. Consider any other suggestions

But First

A reminder of the Master Planning Process in 2007 - 6 years ago

The Maple Park Site Master Plan – 4 Community Meetings

Date Wednesday, May 30, 9:00 a.m.	Meeting Initial Meeting
Wednesday, May 30, 10:00 a.m.	On-Site Team Tour
Wednesday, June 13, 1pm, 3pm, 7pm	*Focus Group Meetings at 218 Madison
Monday, June 18, 7:30pm	*Community Mtg #1 to collect input at Carroll Center
Monday, July 16, 7:30pm	*Community Mtg #2 to present 3 concepts
Monday, August 6, 7:30 p.m.	*Community Mtg #3 public voted on final concept
Monday, August 6, 7:30 p.m.	*Community Mtg #3 public voted on final concept
Monday, August 6, 7:30 p.m. Monday, August 27, 7:30pm	*Community Mtg #3 public voted on final concept Altamanu presented informally to Park Board/PDCC













From Community Meeting #3

Composite drawing made at the meeting

• Dog Park

Close vote on the Dog Park 22 in favor of a dog park and 18 against

• Tennis courts

Most participants were in favor of moving the tennis courts and turning the old tennis court site into a meadow


• Play lot

Most participants were in favor of leaving the play lot in its present location until a future date, when it could be replaced by a new playground away from Harlem

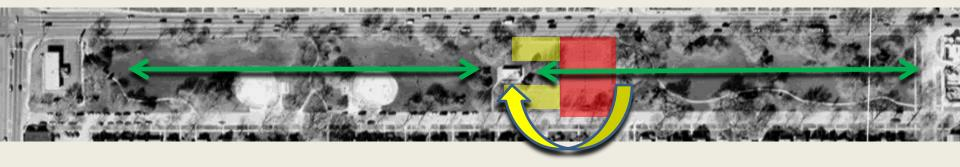
• Participants were in favor of a continuous path around the park.

The park in 2007 - A series of barriers in the center of the park

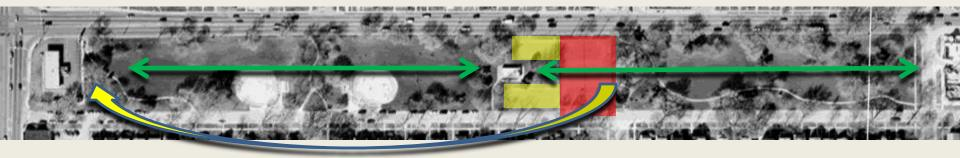




We and kids had to leave the park to get to the Comfort Station



We agreed to move Tennis Courts to the South to act as a barrier to Gas Station



The Park in 2007



The Park in 2011





Old basketball court and tennis courts between playground and comfort station










The Park in 2007 - no pathway along park











Worked to Preserve Trees





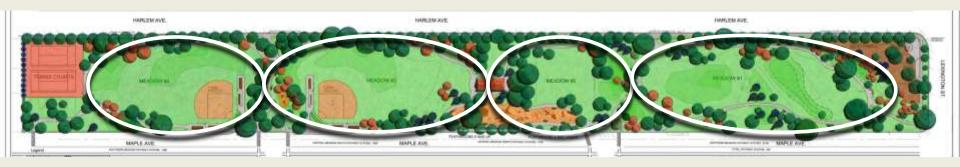




The Master Plan



A series of connected loop paths



Rehab the Ball Fields



Add climbing Boulders in trees between ball fields Successful at Taylor and Beye - but not as tall





Or just use real boulders



Coonley Stone Circle Relatively Inexpensive



Constructed boulders are designed for climbing What would you like?





Site for a shelter and the upgraded playground



Existing Playground Site



Issues: Playground coming to end of life cycle ADA issues with current layout Close to Harlem - Noise and safety Dark at Night – Security issue Blocks the center of park

Proposed Shelter and Playground Site



Away from noise and danger of Harlem

Close to Comfort Station

Still set amidst trees

A low fence will protect kids from any traffic on Maple

Close to Maple and watchful eyes of residents

Visible to Police

Shelter close to playing fields and new playground

Center of Park really opened up

Existing Playground set amidst trees but a barrier in the park and close to Harlem



Keep the trees and mounds but open view into next meadow





Park in 2007

Phase 1



Potential Site of Playground



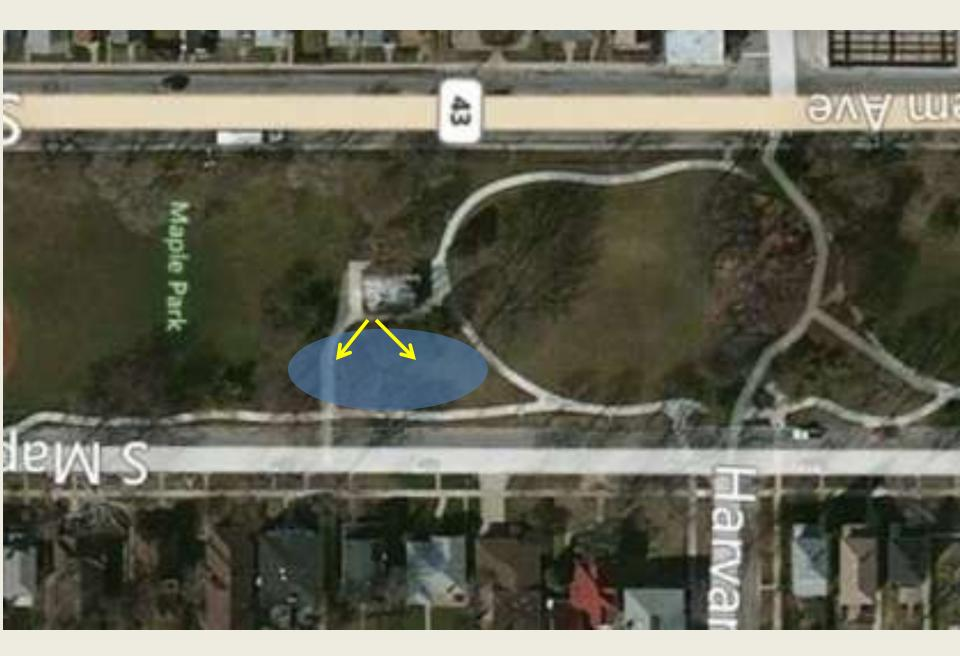
Open up meadows



Shelter can serve Ball field and Play ground



Let's look at site



Potential Site from the Master Plan for the Upgraded Playground



Existing view looking east from Comfort Station

Potential Site from the Master Plan for the Upgraded Playground



Existing view looking east from Comfort Station



Relocation of the path will give us more space



Existing view looking west from Comfort Station




Relocation of the path will give us more space



Existing view looking west from Comfort Station



Relocation of the path will give us more space



The Shelter at Taylor 36'x 24' or 864SF (approx.)

We could have something similar but a little smaller

Another style like the Shelter at Field



What type of Shelter would you like ?



What type of Shelter would you like ?



Concept with Octagon still needs design work





Have to make sure we leave space for paths and connections



Rectangular Shelter







MAPLE AVENUE

Maple Park Exiting Playground 4,800 S. F.

Taylor Park Playground : ± 5,900 S.F.

Field Park Playground: <u>+</u> 6,100 S.F.

Maple Park Proposed Playground: <u>+</u> 6,100 S.F.

What could it look like ?



Taylor Playground has wood chips



We hope to have rubber surfacing like at Field and D97 schools

Examples of Playgrounds Field Park



Field Park



Examples of Playgrounds Taylor





Examples of Playgrounds Taylor



Randolph Street Play Lot



Randolph Street Play Lot





Playground Projects Completed 2012: Longfellow

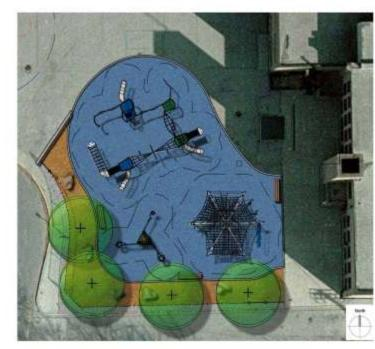




Explorer Dome Cor8863



Canopus GXY925







Cirque ELE500021





Longfellow Elementary School Oak Park District 97

🐨 ak Park Elementary School District 97 Manhard Altamanu 💥 Inc.

11. 27. 2012



Longfellow





Beye Elementary School opens new playground

Friday, September 7th, 2012 12:10 PM



Playground Projects Completed 2012: BEYE



Altamanu 🖞 Inc.

Manhard



Oak Park District 97













Playground Projects Completed 2012: Holmes





Holmes



Holmes



Coming at Mann







Exiting Playground 4,800 S. F.

Taylor Park Playground : ± 5,900 S.F.

Field Park Playground: <u>+</u> 6,100 S.F.

Maple Park Proposed Playground: <u>+</u> 6,100 S.F.